

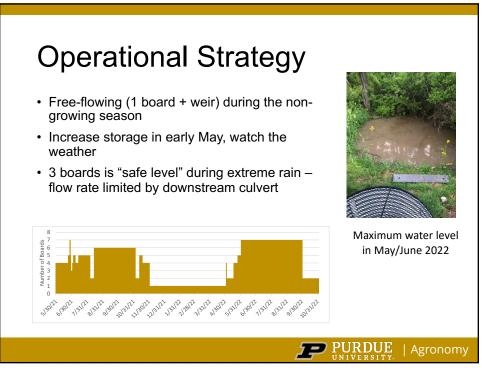
Water Control Structure at Wetland Outlet


- Reconstructed culvert under the access drive prior to US 52
- Replaced old 20" concrete culvert with 30" HDPE
- 6" removeable boards control water level within the wetland




Buried Structure

PURDUE | Agronomy









Field Installation

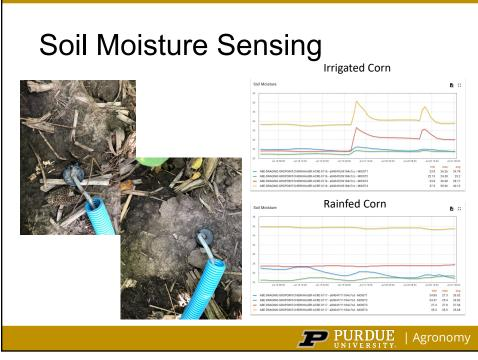
- 4" main extends ~800 ft under county road 500 to Field 70
- Programmable control station in the field: 3 inch sub-mains that extend to corn and soybean treatments
- Pressure control valves control split to 2 inch submains at the fertigation station

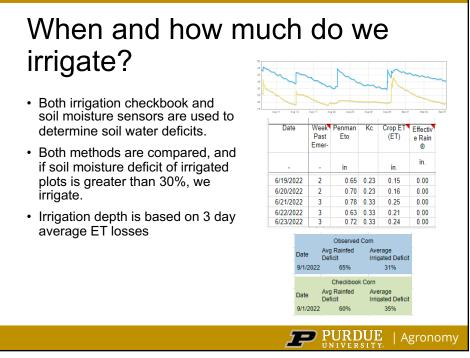


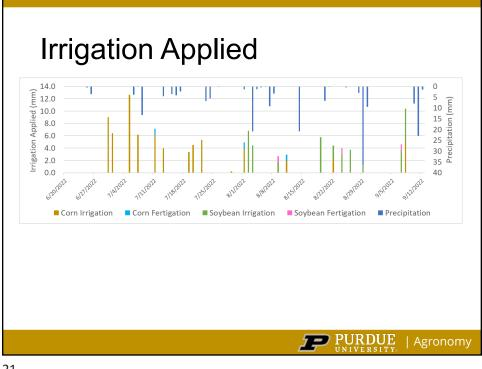




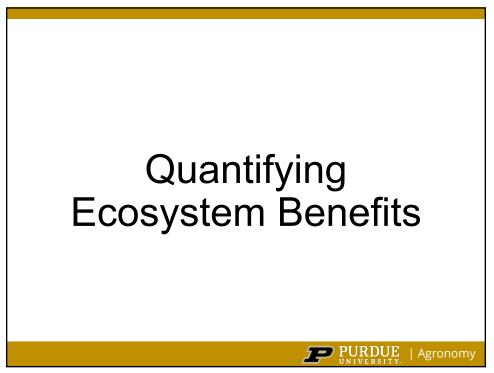










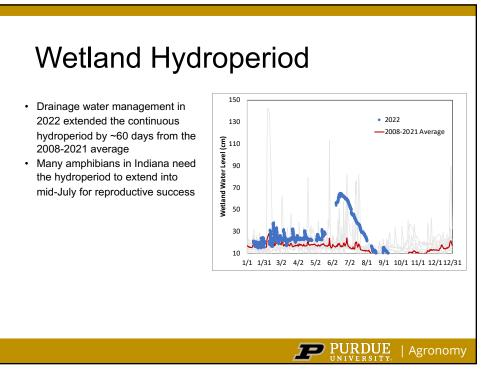


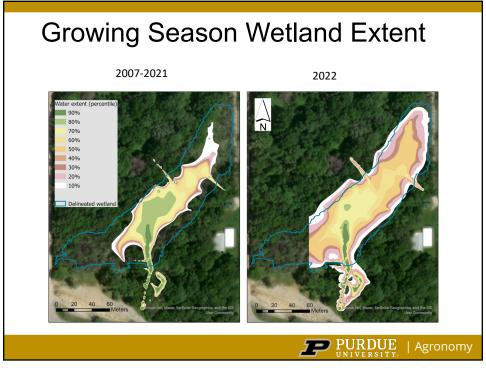
Wetland Habitat

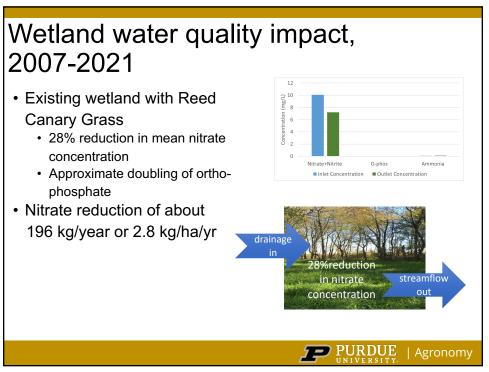
- Wetland already home to some amphibians and crustaceans
- Hydroperiod defines the portion of year that a wetland holds water
- Disturbance regimes lead to either very short or very long hydroperiods

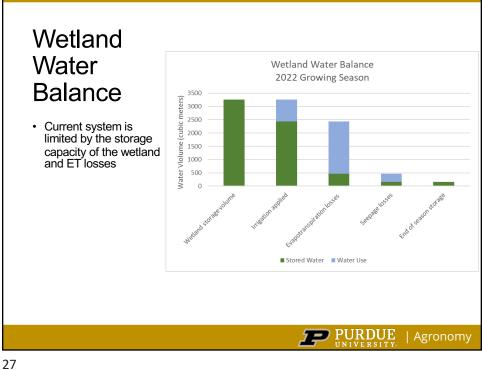


PURDUE | Agronomy

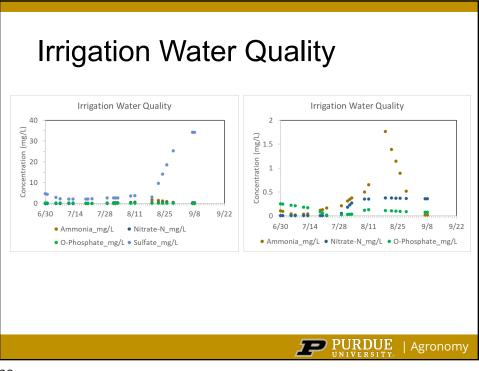


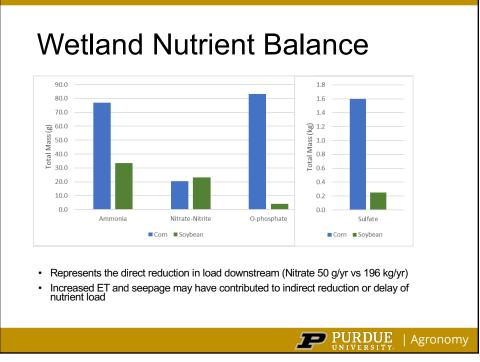


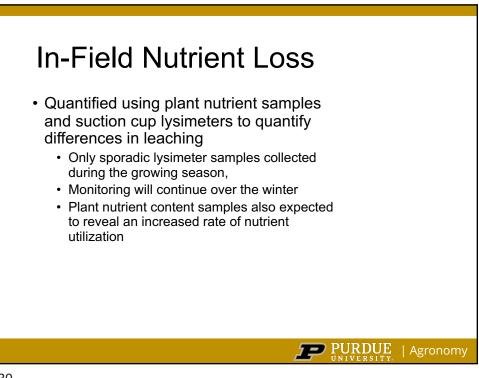






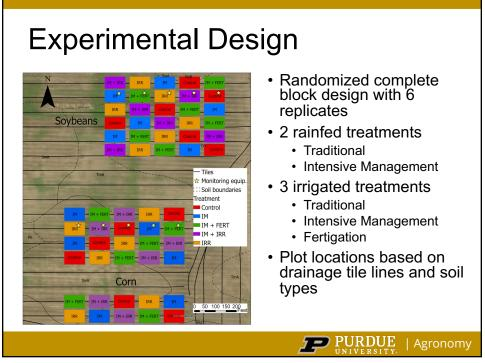









PURDUE | Agronomy







Soybean Treatments

Plot Size

• 55 ft wide x 75 ft long (44 rows wide)

- Control Treatment
 - 140,000 seeds per acre
- Intensive Management (IM)
 - 140,000 seeds per acre
 - 20 lbs S per acre (pre-emergence application)
 - Foliar Fungicide and Insecticide (R4 application)

Fertigation Management (FERT)

- Intensive management practices +
- 12 lbs N per acre (R4, R5, and R6 applications)
- 6 lbs S per acre (R4, R5, and R6 applications)
- 9 lbs K per acre (R4, R5, and R6 applications)

35

| | | Corn | | Soybean | |
|-------|---------------|------|----------|---------|---------|
| Month | Precipitation | IRR | # events | IRR | # event |
| | mm | mm | | mm | |
| Jun | 30 | 9 | 1 | 0 | 0 |
| Jul | 44 | 49 | 9 | 0 | 0 |
| Aug | 114 | 8 | 3 | 33 | 8 |
| Sept | 46 | 5 | 1 | 9 | 2 |
| Total | 234 | 71 | 12 | 42 | 9 |

PURDUE | Agronomy

PURDUE

Agronomy

